

Prepared for the Town of Richlands, VA October, 2013

CC community design CC assistance center College of Architecture + Urban Studies Virginia Polytechnic Institute and State University

Richlands' Clinch River Pedestrian Walkway Extension Conceptual Design

PROJECT TEAM

Elizabeth Gilboy Director

Lara Browning Landscape Architecture Project Coordinator

Matthew Dunn Undergraduate Student, Landscape Architecture

> Jen Jessup Landscape Designer

Alyssa Malobicky Undergraduate Student, Landscape Architecture



CDAC Team Members: Jen Jessup, Alyssa Malobicky, Elizabeth Gilboy, Matt Dunn, and Lara Browning



Richlands' Clinch River Pedestrian Walkway Extension Conceptual Design

Acknowledgments

Rod Cury Richlands Vice Mayor

Lynna Mitchell Tazewell County Free Press

Richard Smith Richlands Planning Commission Chairman

> James Taylor Richlands Public Works Director

Timothy Taylor Richlands Town Manager

Richard Vance Richlands Customer Service Representative

3

Members of the Planning Commission



Richlands' Clinch River Pedestrian Walkway Extension Conceptual Design

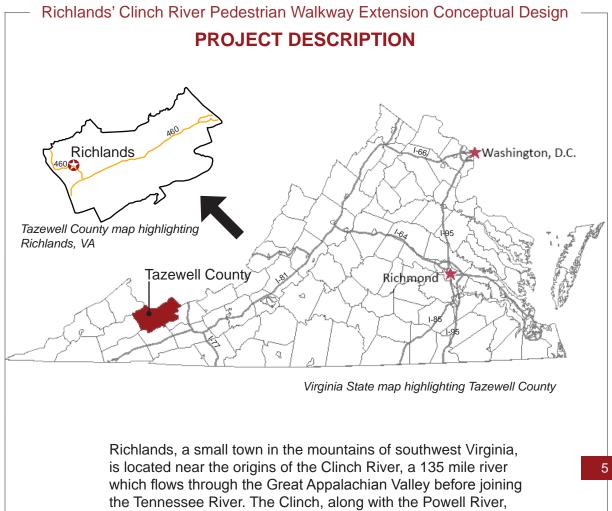
TABLE OF CONTENTS

Project Description 5 **Design Process & Site Visit Inventory & Analysis** 8 **Preliminary Design Concepts** 28 **Clinch River Access Points** 31 4th Street and River's Edge 32 Front Street and Incubator Park 33 Swinging Bridge Park 34 **Community Meeting** 35 **Final Design Concepts** 36 **Route Options** 40 Conceptual Master Plan 41 Trail Zones and Identification Map 42 Front Street and Incubator Park 43 Case Studies: Railroad Crossings 45 Supply Yark Parking Lot 46 Buffers 47 Swinging Bridge Park 50 **Riparian Buffer Planting Species** 51 Sustainable Materials 52 Greenway and Property Values 53 Conclusion 54 Appendix 55 C community design

assistance center

ollege of Architecture + Urban Studies irginia Polytechnic Institute and State University

Table of Contents



which flows through the Great Appalachian Valley before joining the Tennessee River. The Clinch, along with the Powell River, is considered one of the only ecologically intact (undammed) headwaters of the Tennessee River system and is the home of a number of rare and endangered species.¹

Originally established as a planned community whose economy would be supported by mining of rich coal deposits, Richlands was intended to be the Pittsburgh (PA) of the South by the Clinch Valley Coal and Iron Company of Philadelphia. The coming of the Norfolk & Western Railroad supported the capital investment to create a town that would manufacture products such as steel, brick, and glass. It also showcased the deluxe Hotel Richlands and other businesses as well as residential areas. Because the Town was uniquely situated along the Clinch River, the plan encompassed development and growth along both sides of the river. One particular stretch of railway, which paralleled the Clinch River, was used for transporting raw materials for brick manufacturing. It was this piece of original railroad track bed that paved a way to the future. In 2000, the Town of Richlands received a Transportation Enhancement grant from the Virginia Department of Transportation to create a



Richlands' Clinch River Pedestrian Walkway Extension Conceptual Design **PROJECT DESCRIPTION**

walking trail along the old railroad track in order to connect the Williams Field/Critterville Playground to downtown Richlands.² The trail's official name is the Clinch River Pedestrian Walkway. A portion of the trail was built, but plans to connect the trail to downtown Richlands were not completed.

The Community Design Assistance Center was tasked with developing a conceptual design for a greenway that extends the existing walking trail approximately 1.67 miles to complete the connection to downtown and a historic swinging bridge. The goal would be to provide increased benefits and equal access to the river for the larger community.³

6

¹Taken from the Nature Conservancy (1/29/13)

<htp://www.nature.org/ourinitiatives/regions/northamerica/unitedstates/tennessee/placesweprotect/clinch-river.xml>

²Taken from the Town of Richlands Application (2/25/13)

³Taken from the Town of Richlands Application (2/25/13)



Richlands' Clinch River Pedestrian Walkway Extension Conceptual Design DESIGN PROCESS & SITE VISIT

The design process began with an initial site visit to Cleveland in June 2013. The CDAC team met with project stakeholders and walked along sections of the Clinch River and downtown Richlands to assess possible route options and focal areas. By gathering on-site data and documenting the site, the team was able to understand the opportunities and constraints for the greenway extension. This analysis would later influence the design concepts.

After careful consideration of all the factors, a set of preliminary conceptual design alternatives were developed and presented to the community in July, 2013. The team worked closely with the community members to better understand their vision for the greenway. After the presentation, tables were set up with different focal areas of the greenway where community members could discuss their interests. Based on community feedback, the design alternatives were then revised and combined into a final conceptual master plan.

The final master plans were presented at a second and final community meeting in September, 2013.



CDAC team member, Alyssa Malobicky, discusses design concepts with local community members.



A local community member provides feedback on preliminary concepts.



CDAC team members Matt Dunn and Alyssa Malobicky present preliminary conceptual designs at a community meeting.



Richlands' Clinch River Pedestrian Walkway Extension Conceptual Design INVENTORY & ANALYSIS

During the initial site visit to Richlands, the team inventoried existing site elements and analyzed site conditions. The inventory was predominantly based on topography, property ownership, vehicular and railroad circulation, open space areas, views, surrounding landscape character, potential access points to the river, and potential access points to the greenway from residential neighborhoods and the hospital. These items became the foundation for analysis studies that would lead to a conceptual understanding of possible routing options for the trail system.

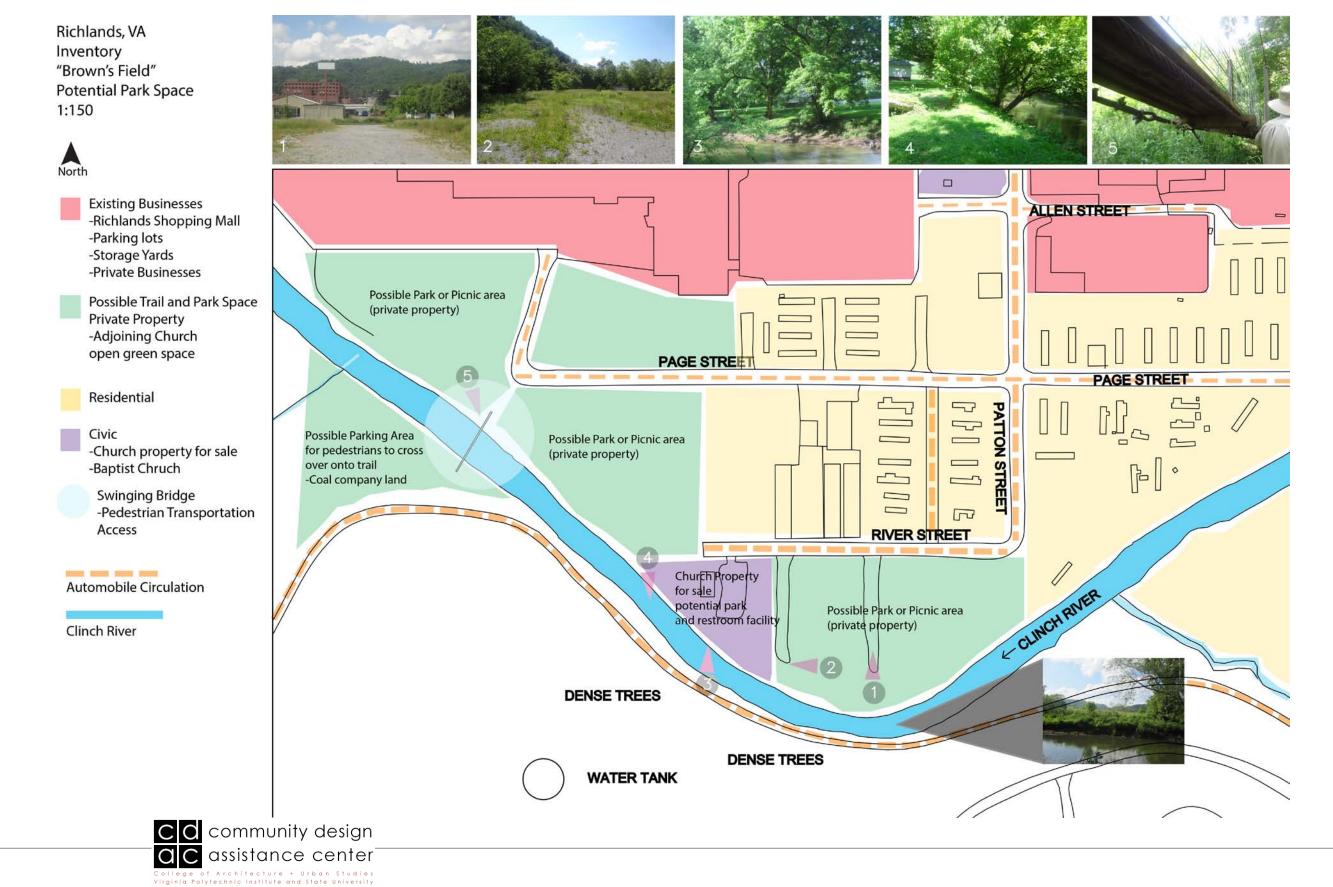
The inventory and analysis maps can be seen on the following pages.



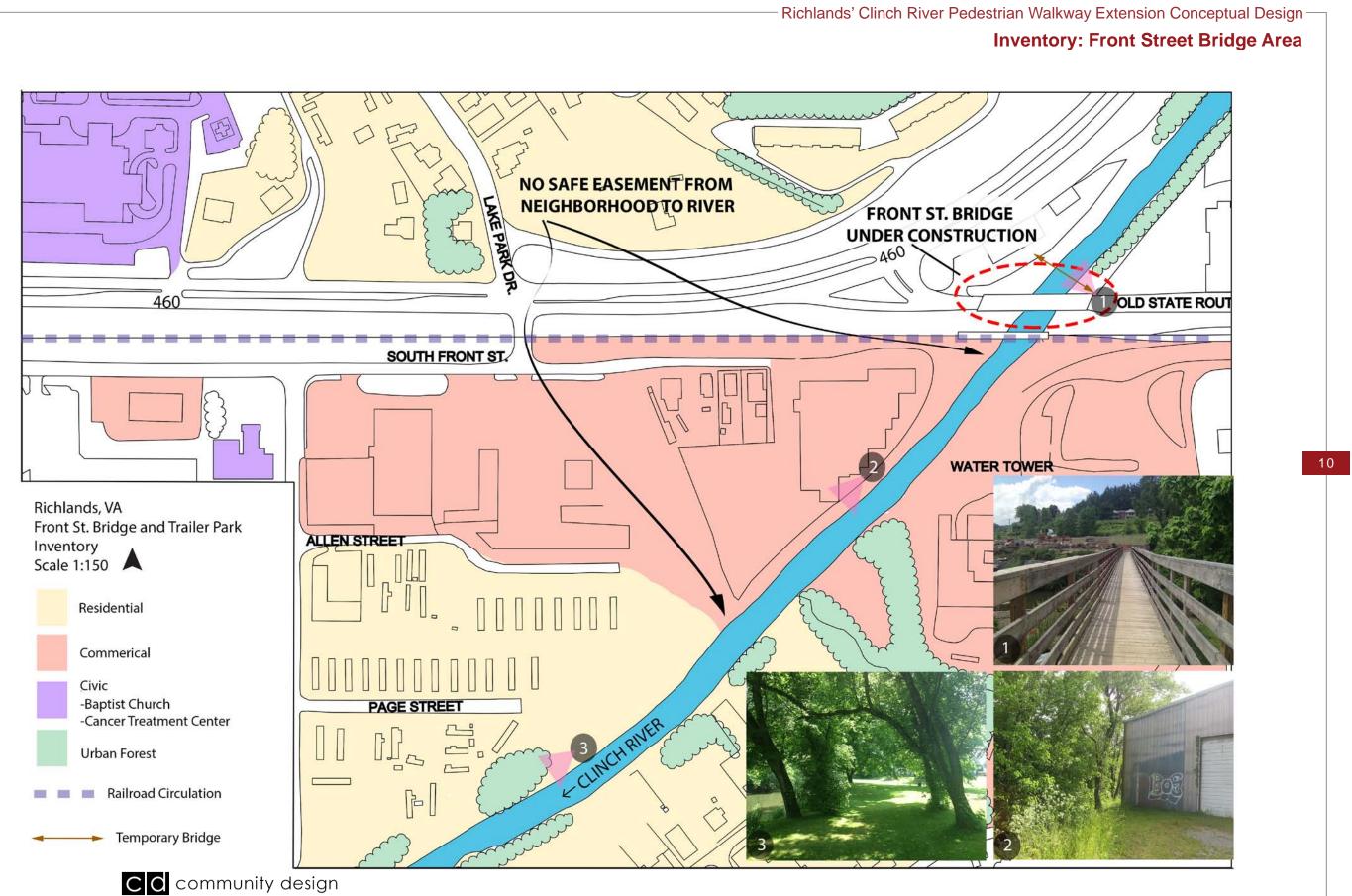




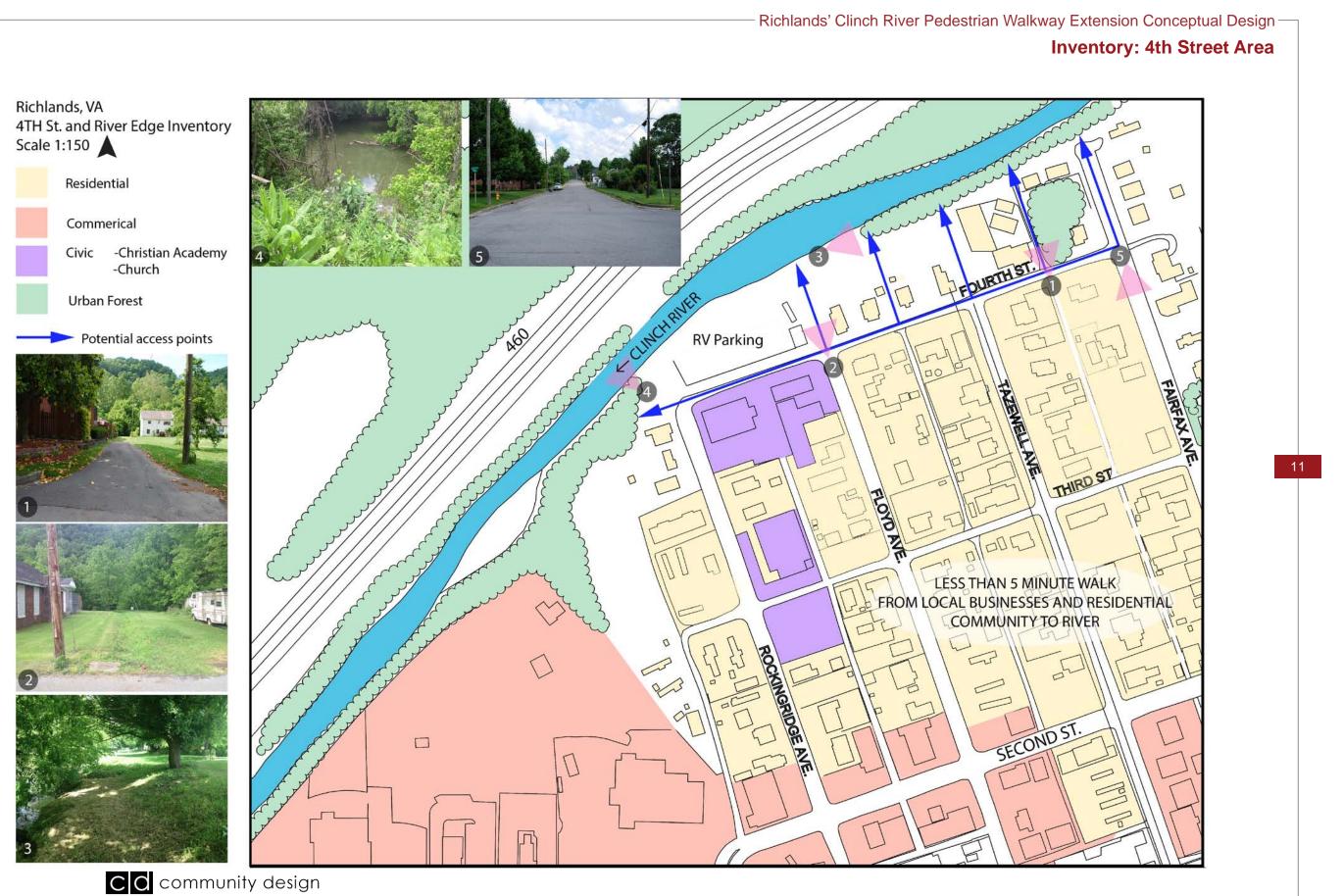




- Richlands' Clinch River Pedestrian Walkway Extension Conceptual Design — **Inventory: Swinging Bridge Area**



OC assistance center College of Architecture + Urban Studies Virginia Polytechnic Institute and State University







College of Architecture + Urban Studies Virginia Polytechnic Institute and State University



College of Architecture + Urban Studies /irginia Polytechnic Institute and State University

- Richlands' Clinch River Pedestrian Walkway Extension Conceptual Design — Inventory: 2nd Street Bridge Area

Richlands, VA Inventory "Second St. Bridge" Potential Trail Entry 1:150

North





Residential

Existing Businesses -Auto Repair -Shopping Districts -Private Businesses

Municipal - Police Department

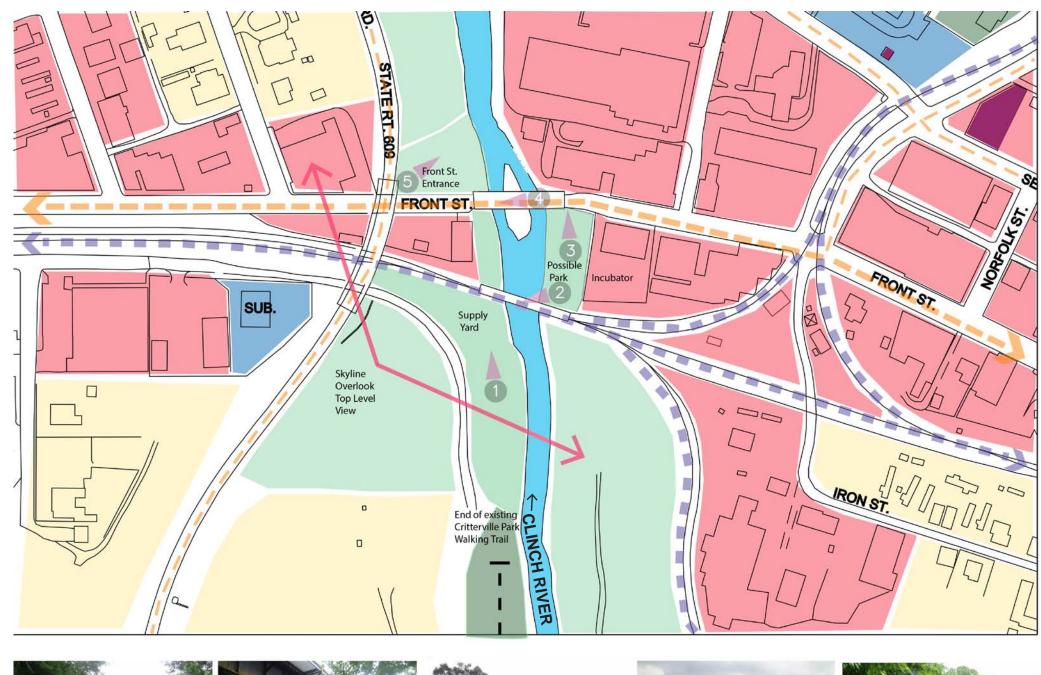
Existing -Britt's Park -Baseball Fields

Urban Forested

Automobile Circulation

Railroad Circulation

Clinch River







- Richlands' Clinch River Pedestrian Walkway Extension Conceptual Design — **Inventory: Business Incubator Area**

Richlands, VA Inventory "Incubator" Potential Nature Park 1:150



Attractions -Brick Sculpture -Town Mural

Existing Businesses -Shopping Districts -Private Businesses



Municipal

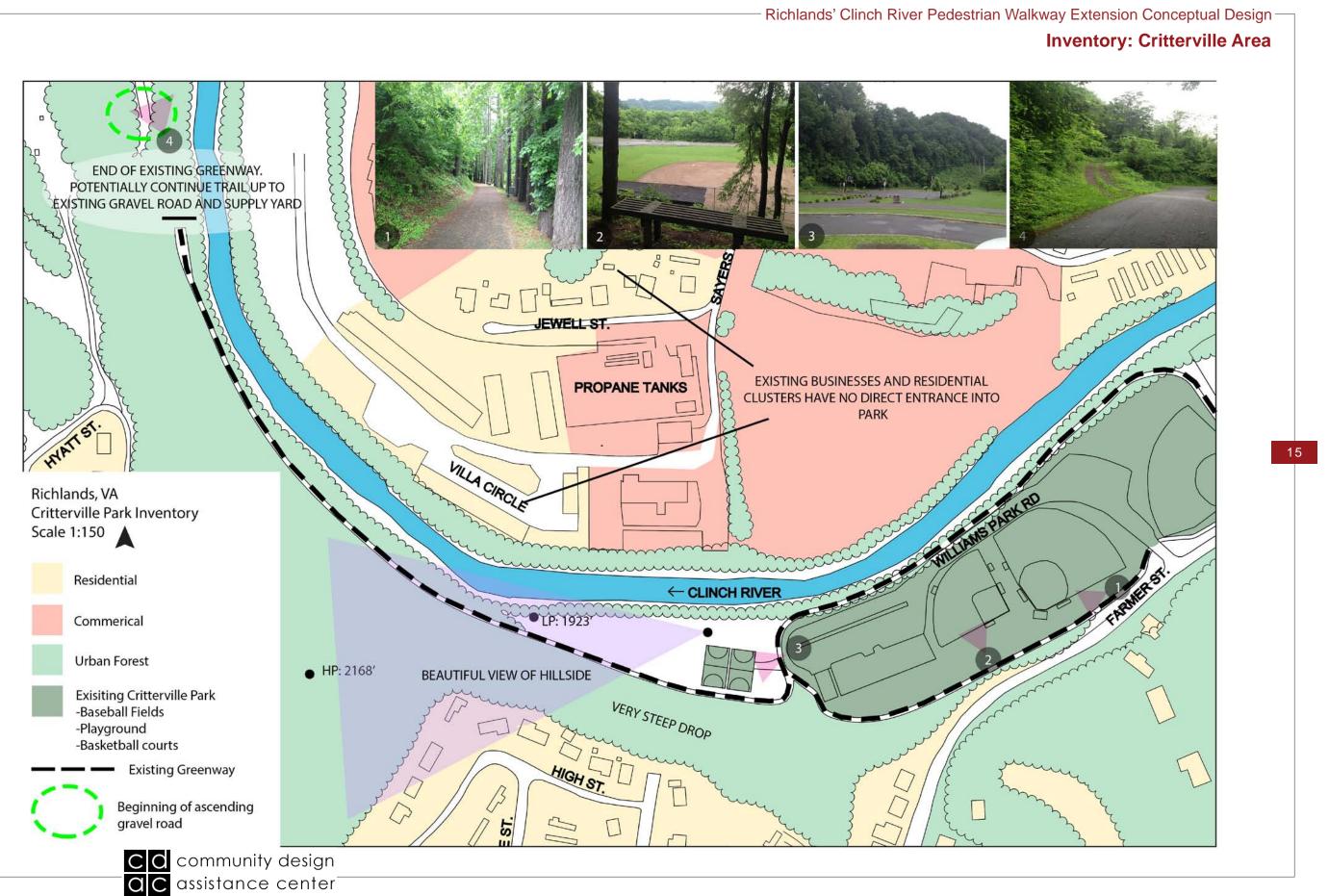
Existing -Existing Critterville Trail

Urban Forested

Automobile Circulation

Railroad Circulation

Clinch River



ollege of Architecture + Urban Studies irginia Polytechnic Institute and State University

